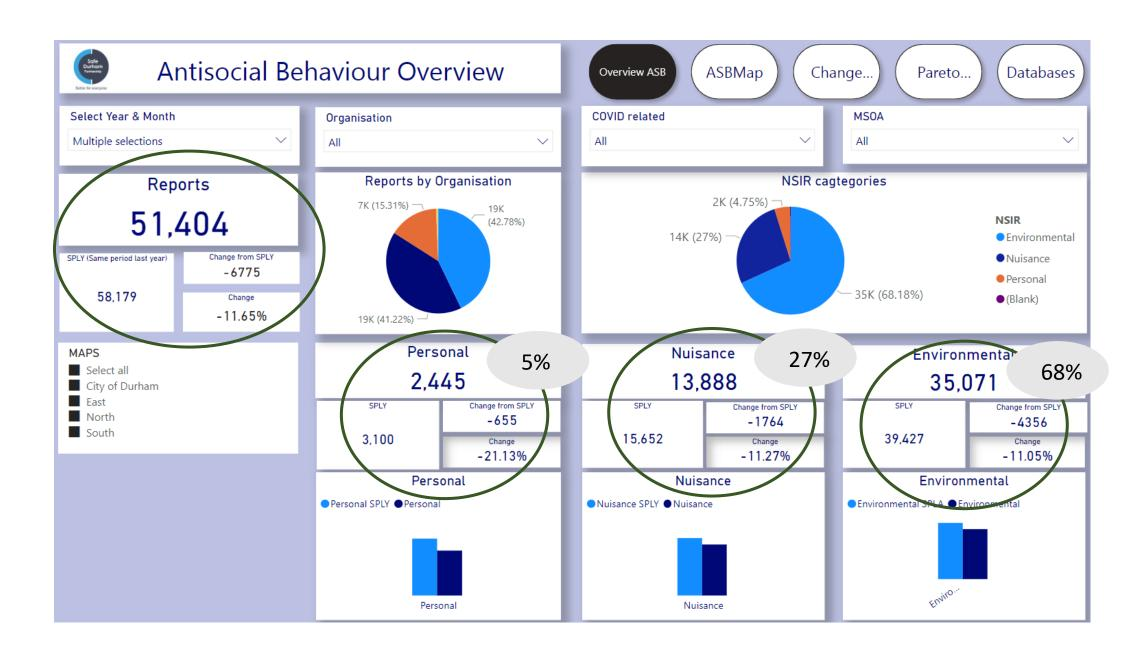
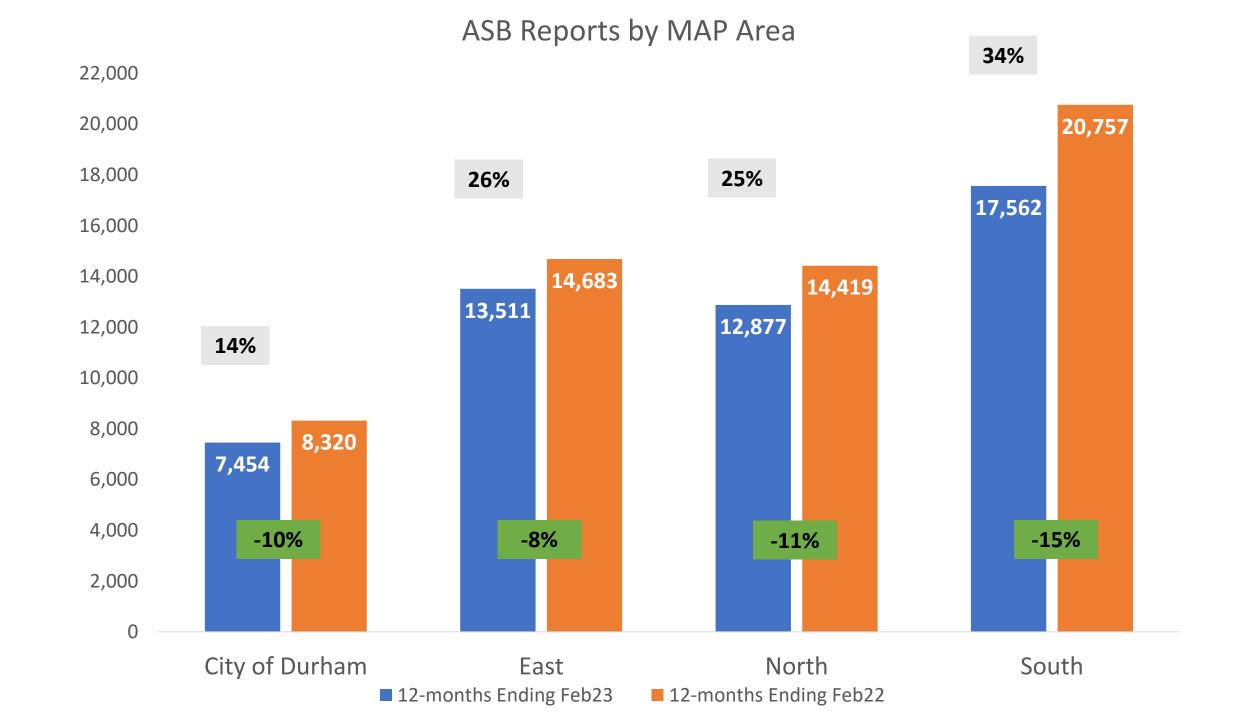
ASB Strategic Group

Performance Update March 2022 – Feb 2023

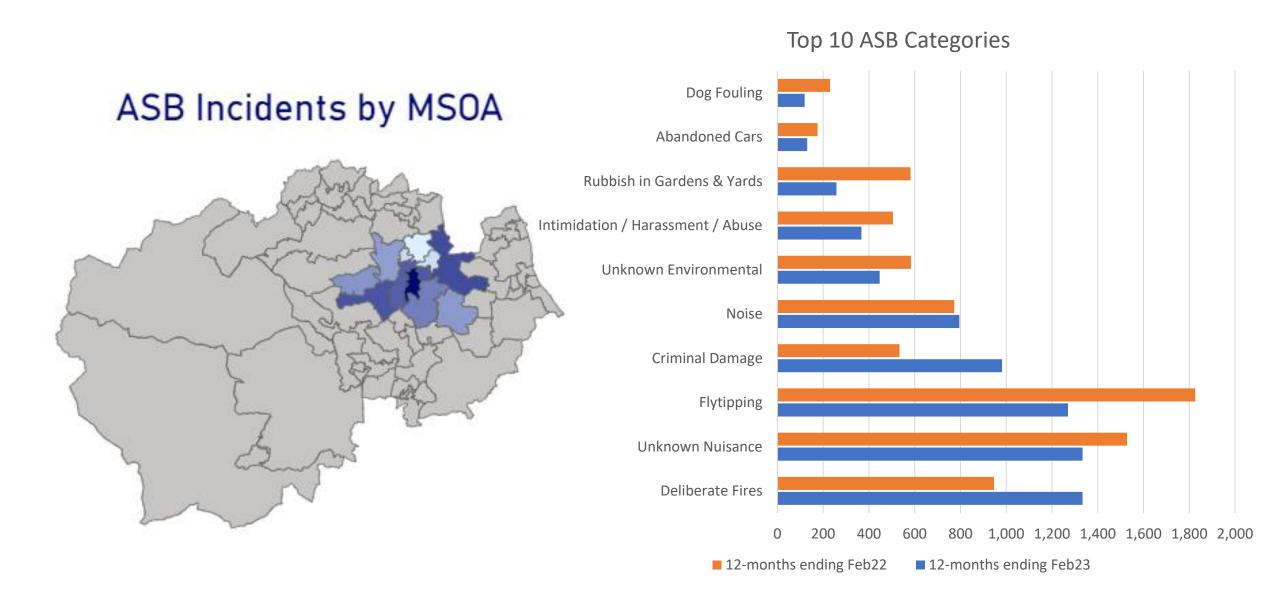




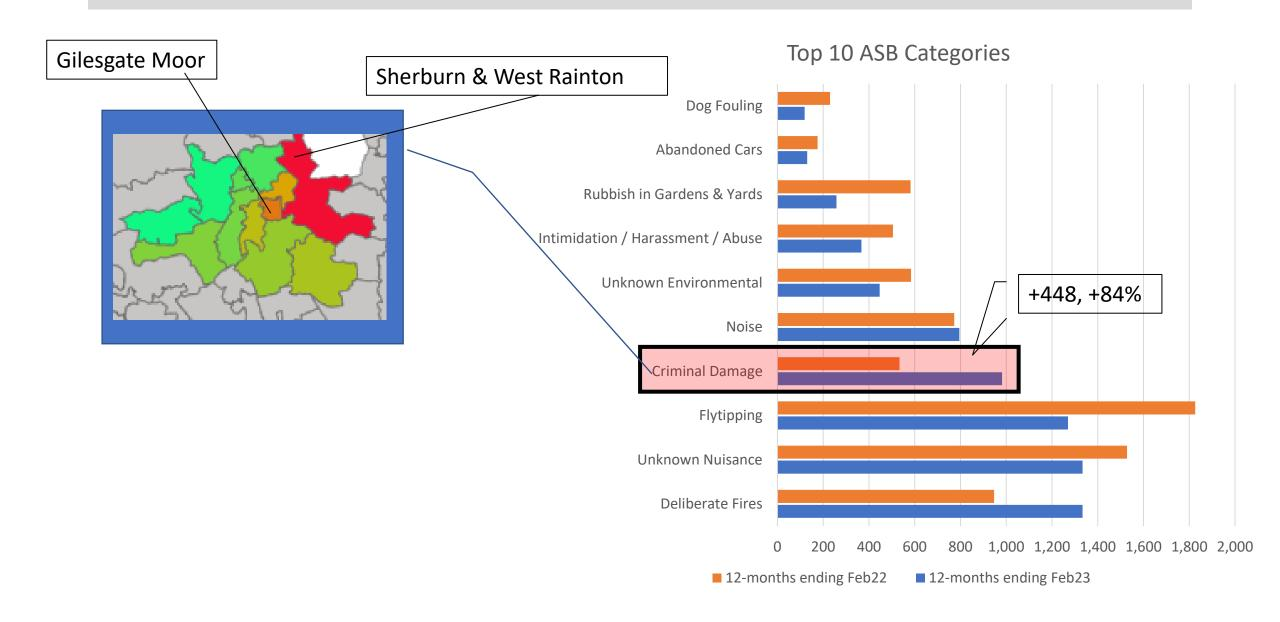




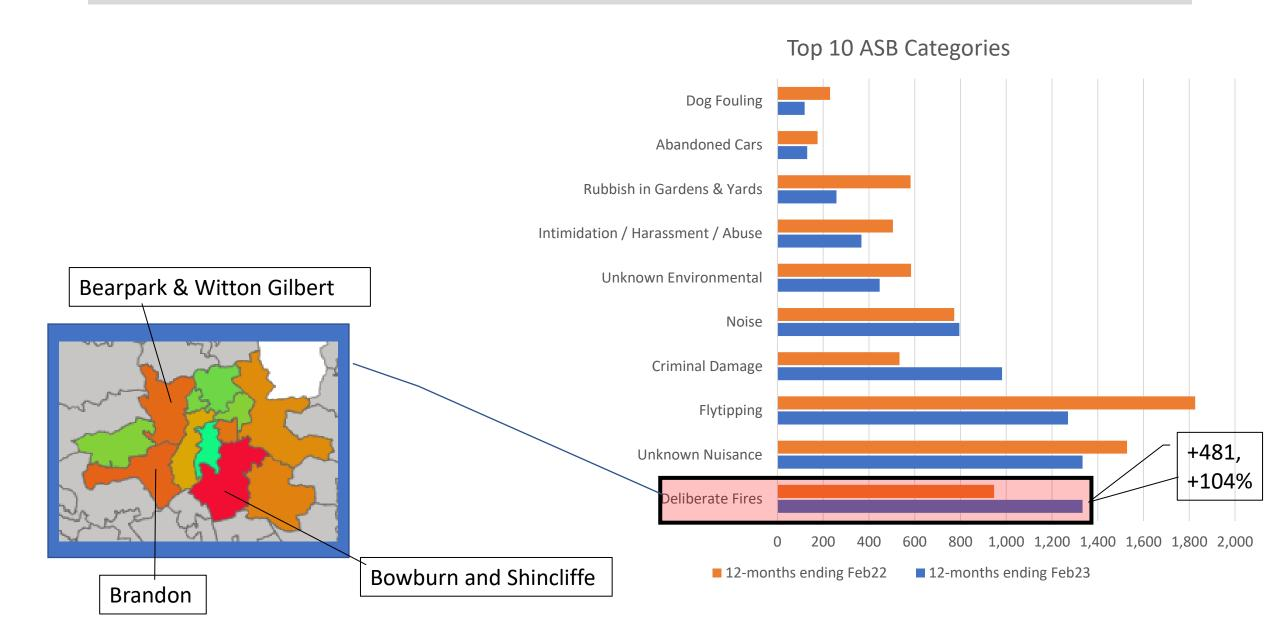
City of Durham MAP – 14% of reports

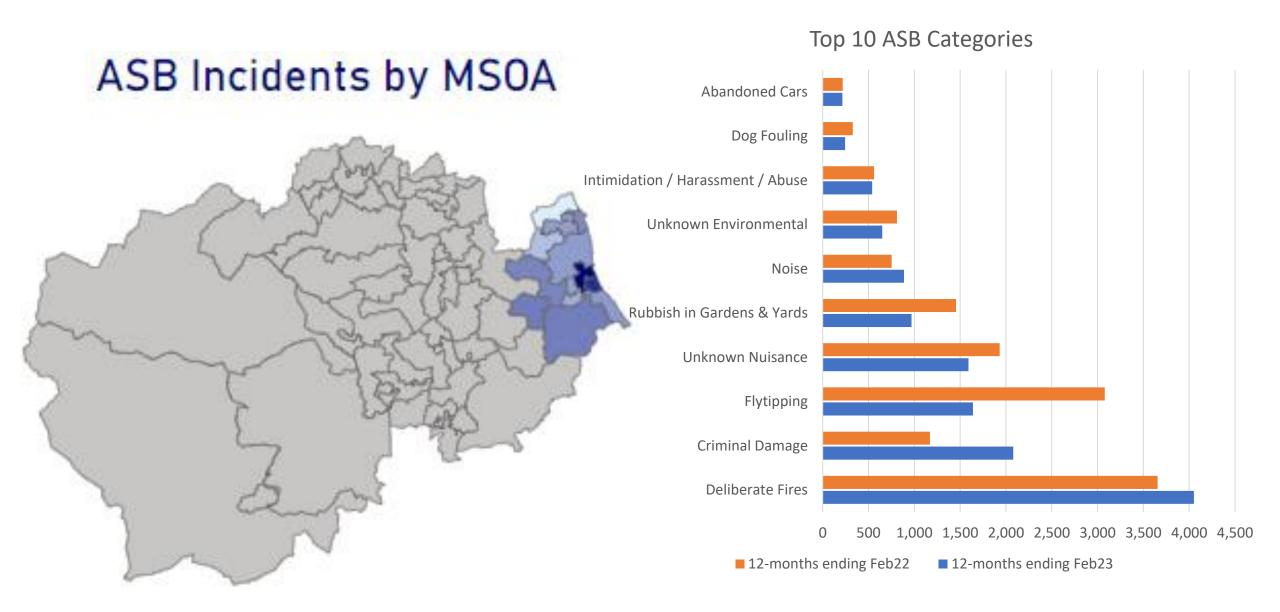


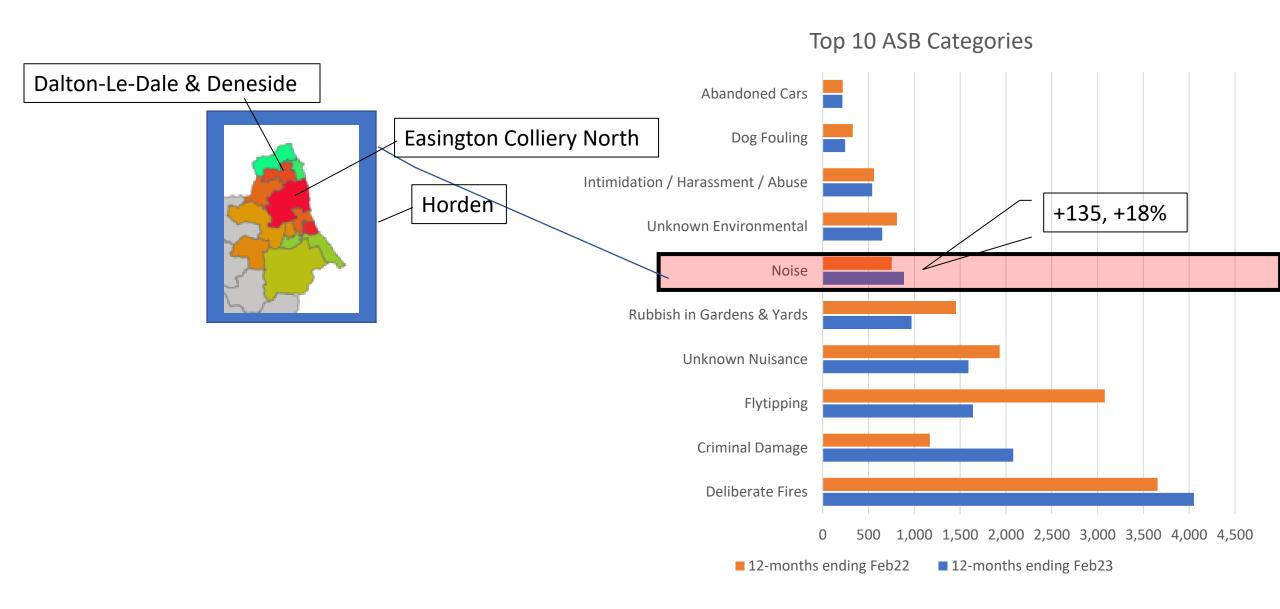
City of Durham MAP – 14% of reports

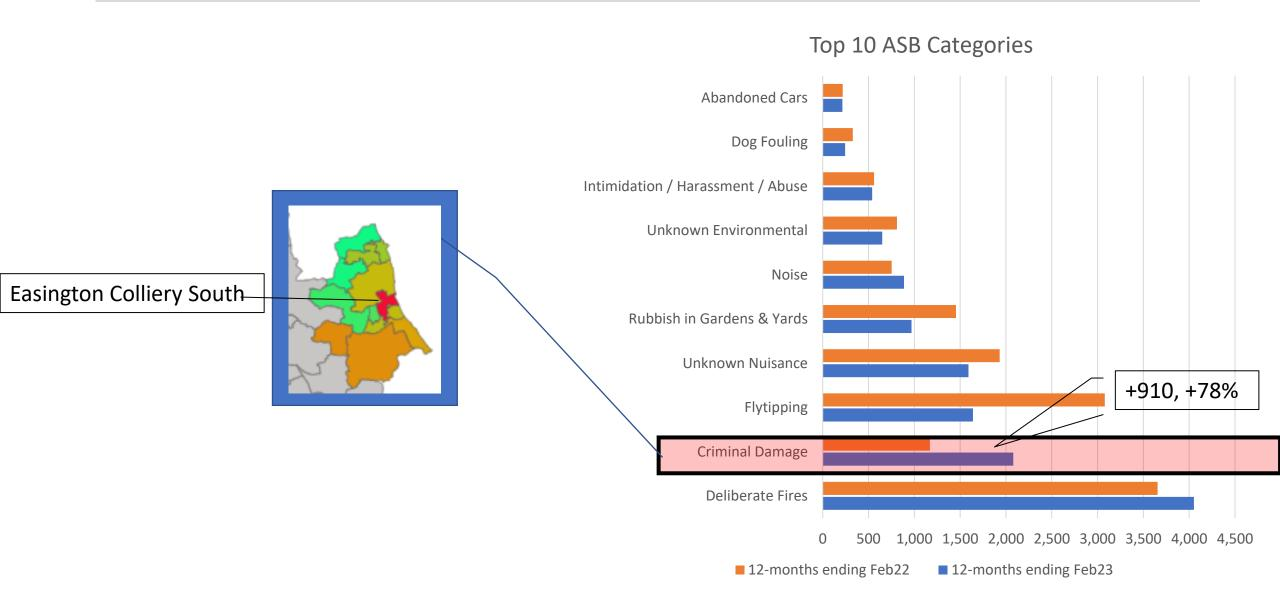


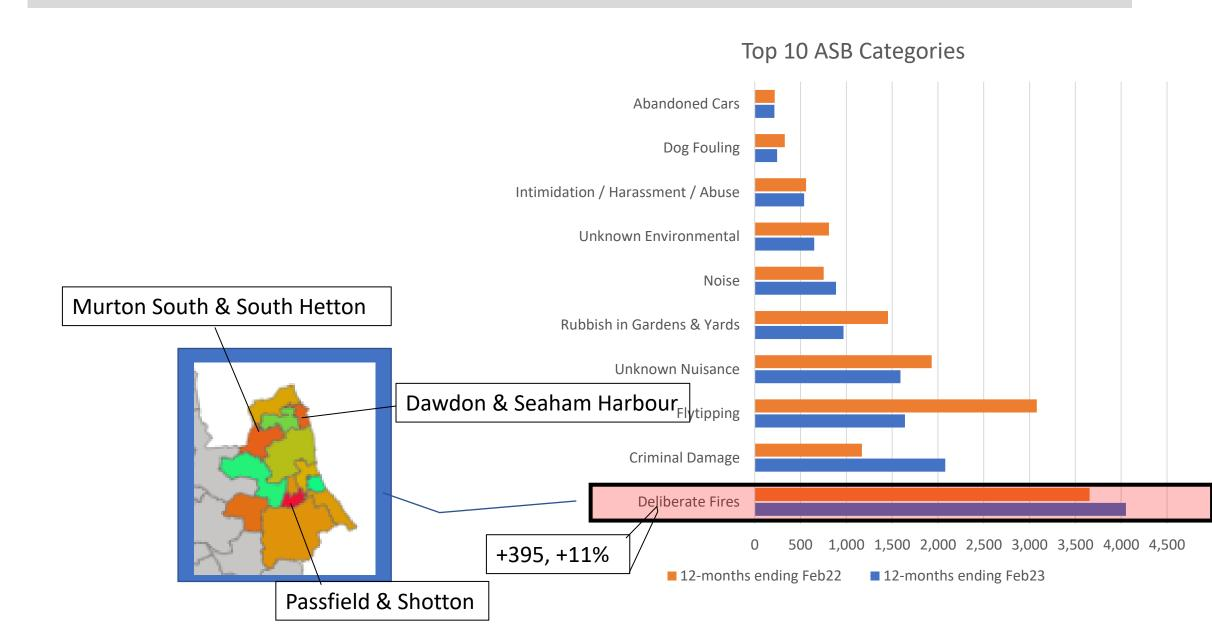
City of Durham MAP – 14% of reports

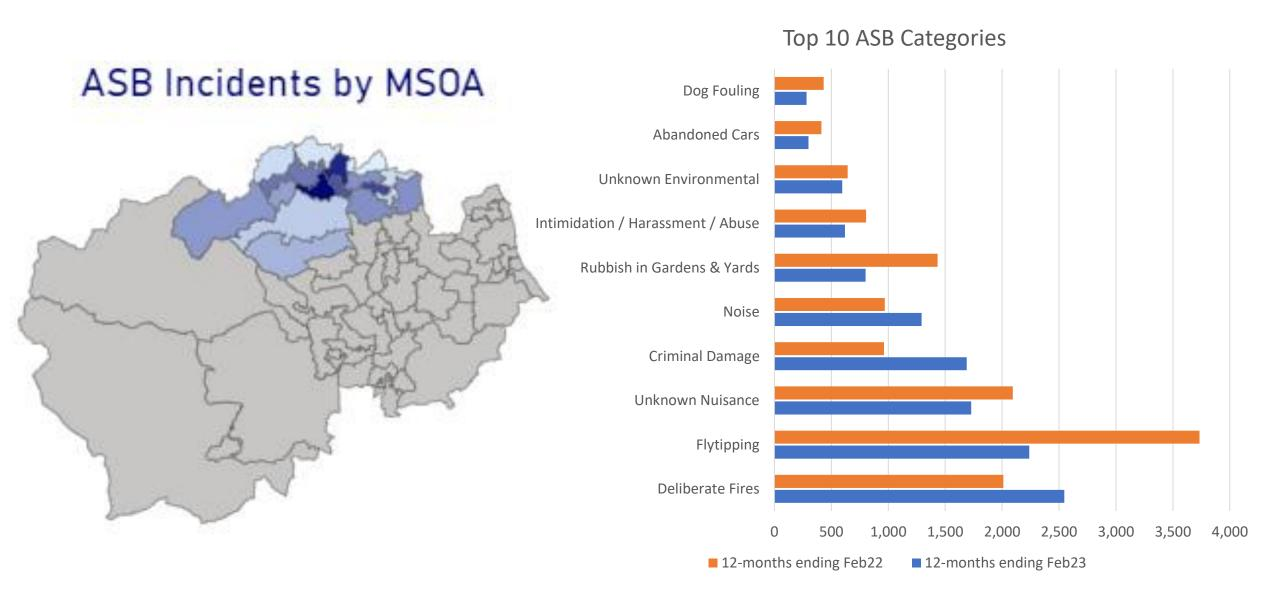


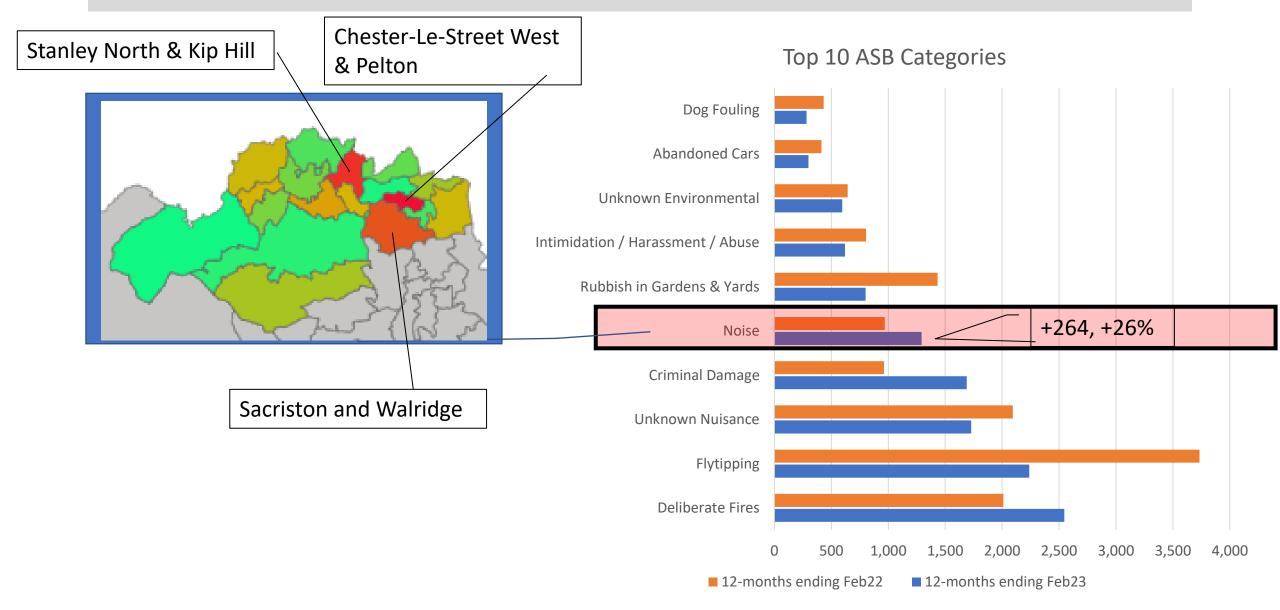


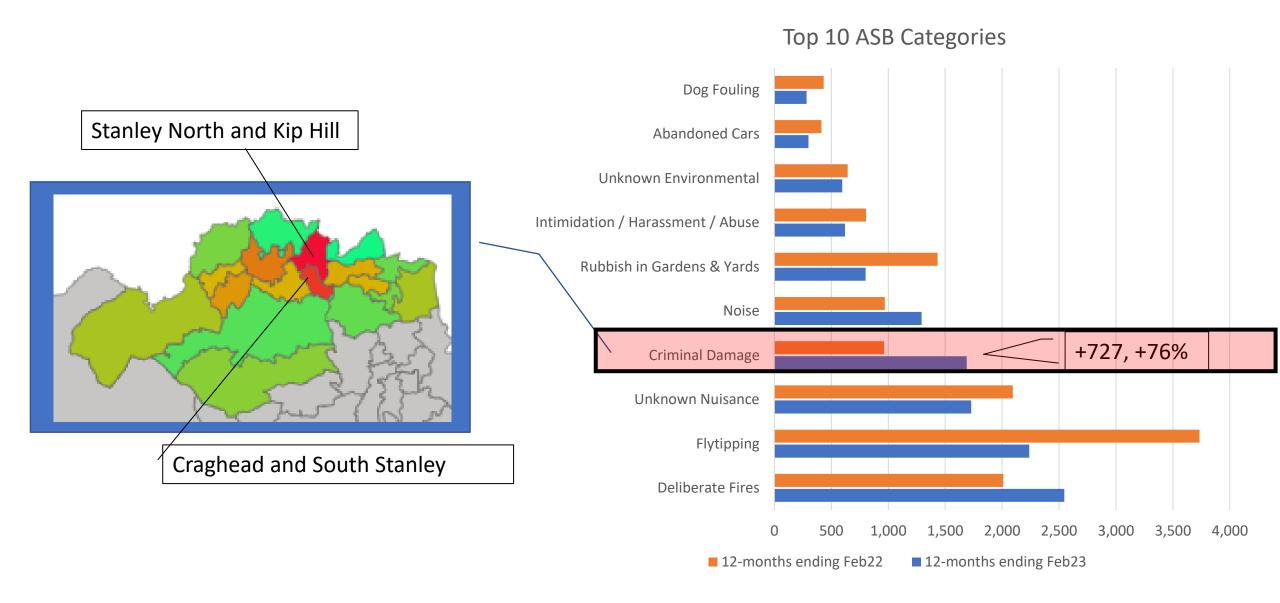


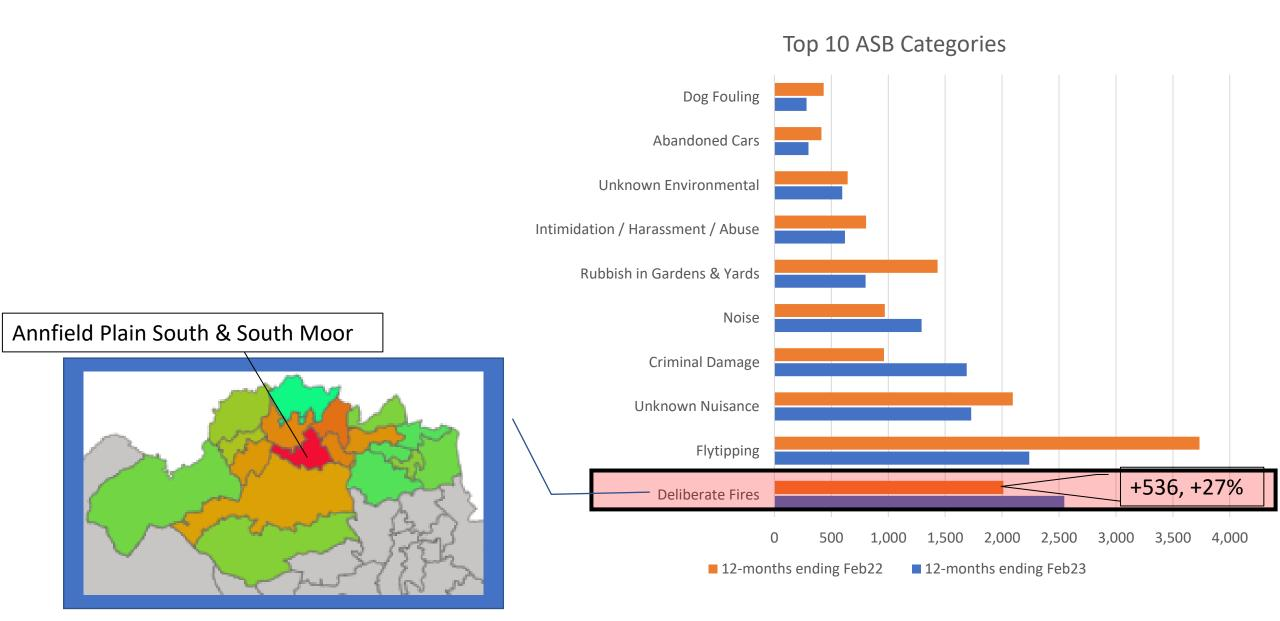


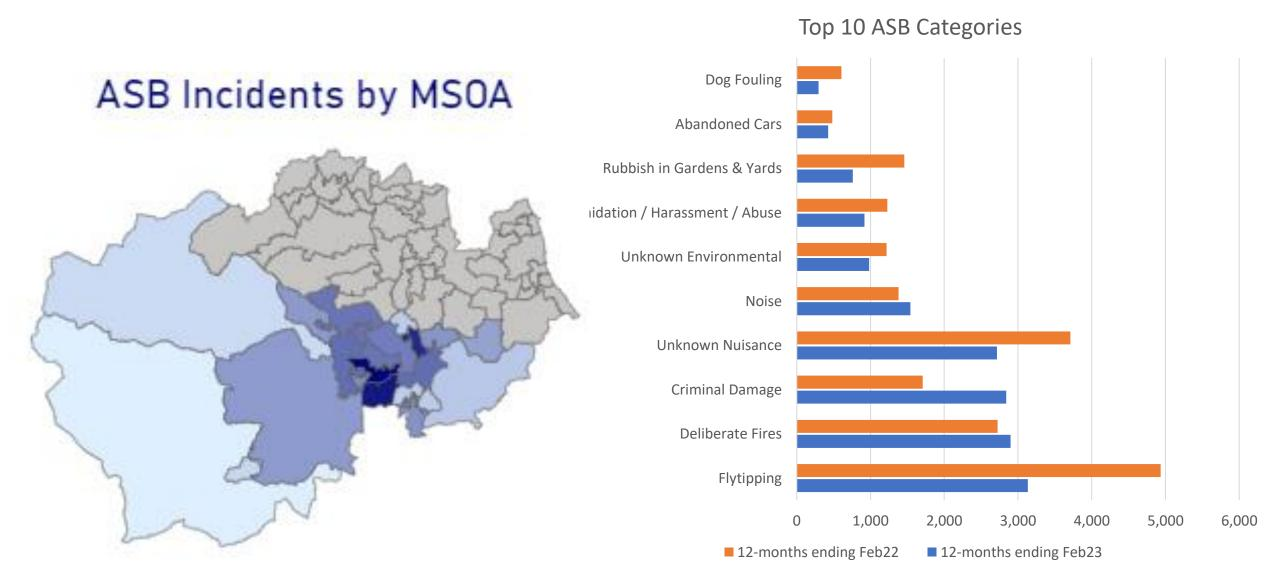


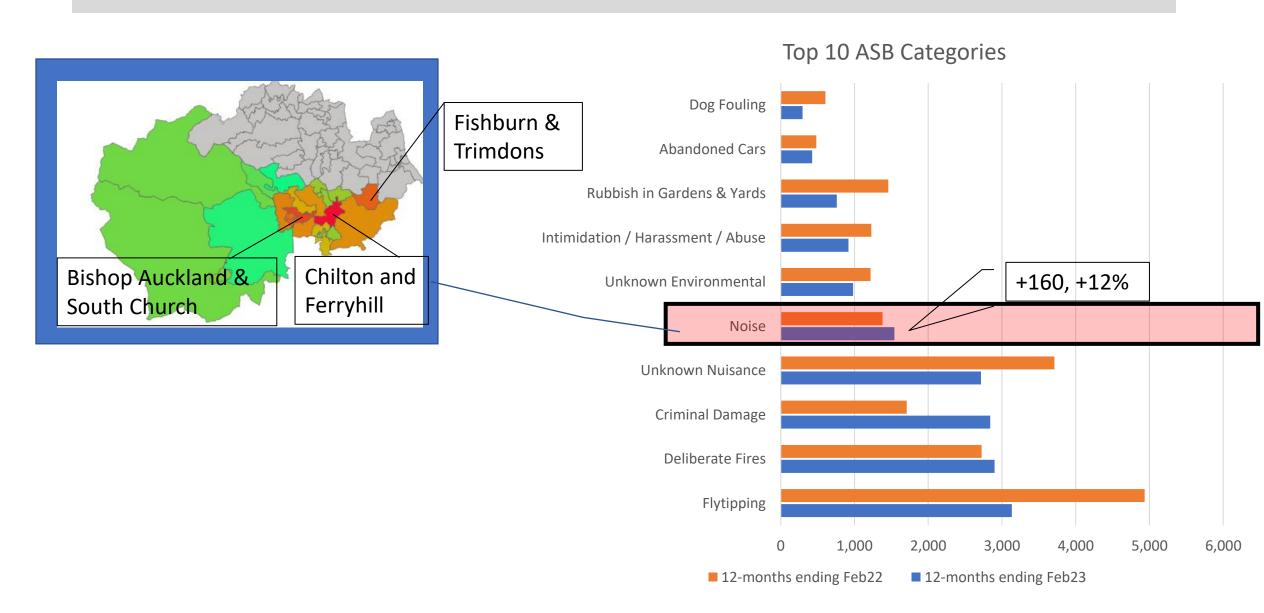




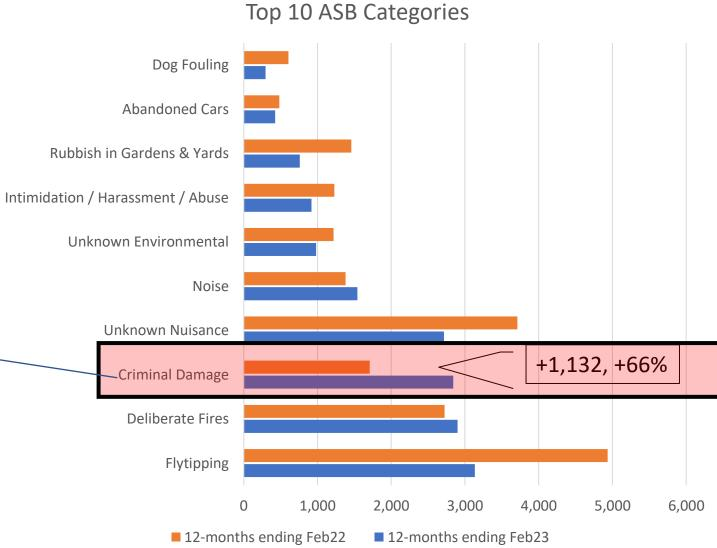


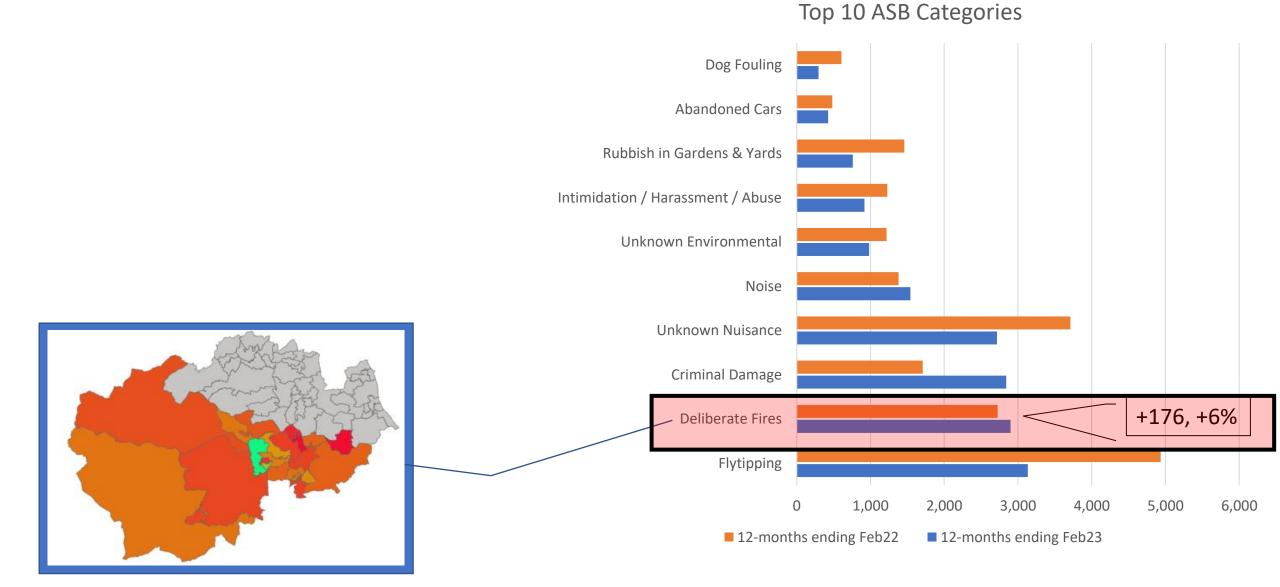






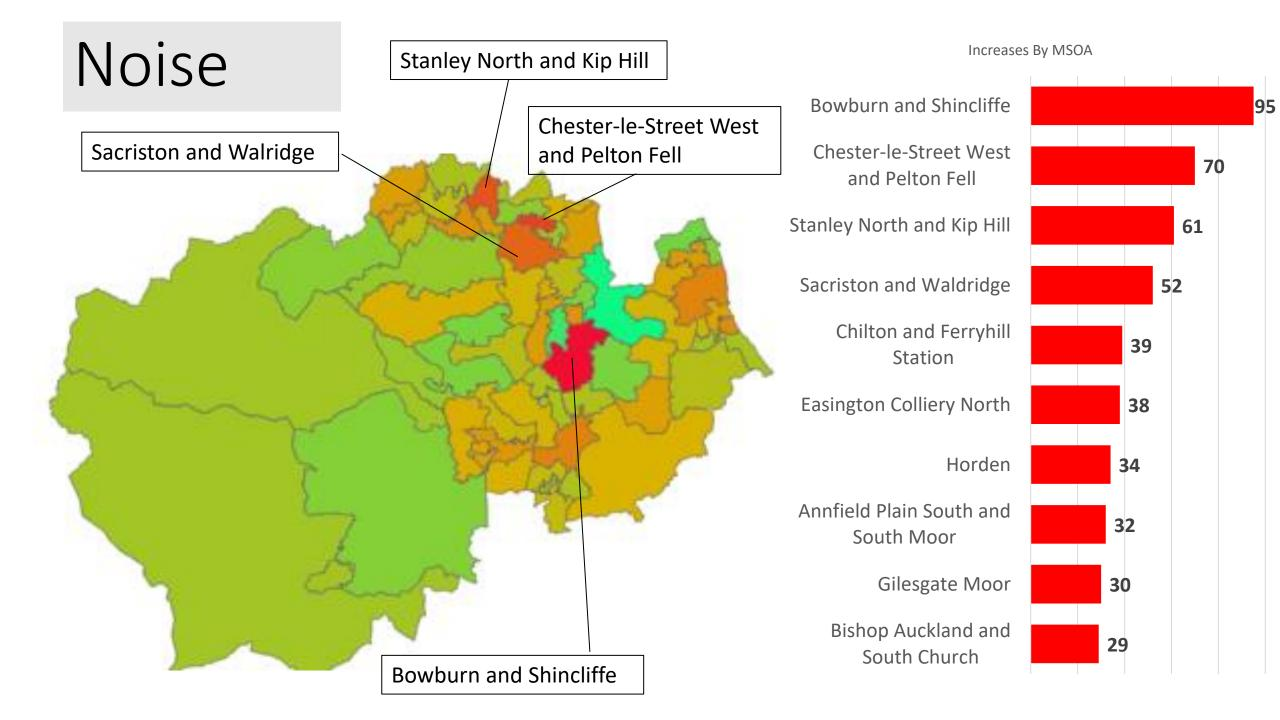






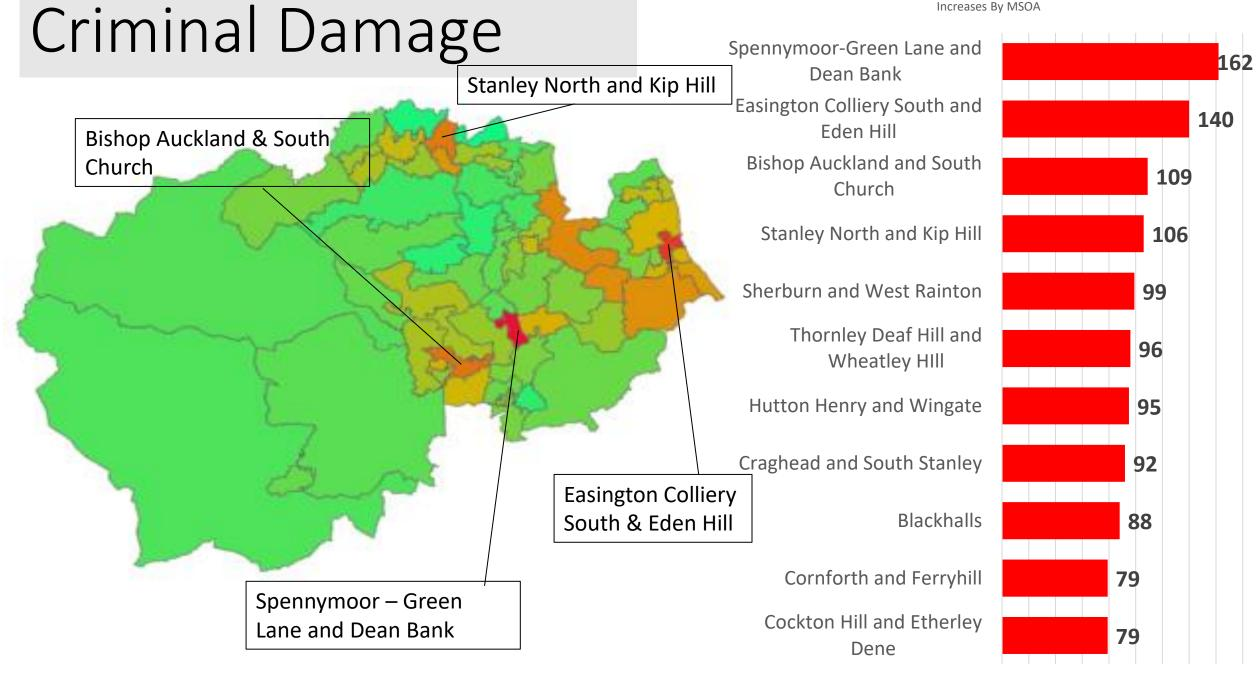
Noise

	Mar21 – Feb22	Mar22 – Feb23	No. increase	% increase
City of Durham	773	795	+22	+3%
East	752	887	+135	+18%
North	970	1,293	+323	+33%
South	1,381	1,541	+160	+12%
	3,876	4,516	+640	+17%



Criminal Damage

	Mar21 – Feb22	Mar22 – Feb23	No. increase	% increase
City of Durham	534	982	+448	+84%
East	1,170	2,080	+910	+78%
North	962	1,689	+727	+76%
South	1,708	2,840	+1,132	+66%
	4,374	7,591	+3,217	+74%



Deliberate Fires

	Mar21 – Feb22	Mar22 – Feb23	No. increase	% increase
City of Durham	947	1,334	+387	+41%
East	3,656	4,051	+395	+11%
North	2,011	2,547	+536	+27%
South	2,723	2,899	+176	+6%
	9,337	10,831	+1,494	+16%

Bowburn and Shincliffe

65

Stanley